Tectonic Context and Implications of the Canterbury, New Zealand Earthquake Sequence

Kevin P Furlong Geodynamics Research Group Geosciences Penn State University


> Gavin P Hayes NEIC US Geological Survey

Mark Quigley Geological Sciences University of Canterbury

Harley Benz NEIC US Geological Survey







What's the Deal With These Christchurch Earthquakes?

Some Questions:

•Why are we having these earthquakes (main event and aftershocks), and when will they stop?

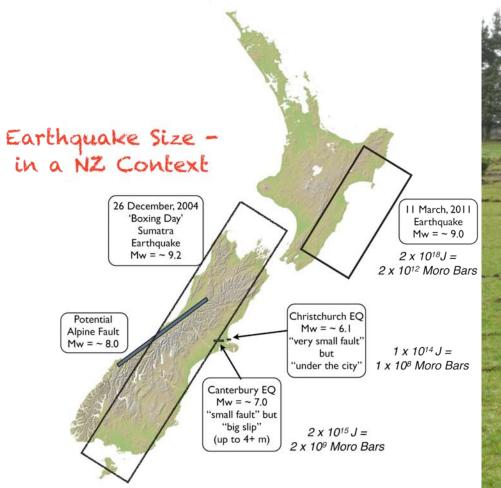
•What about gaps? Can they have big earthquakes?



These are questions that Earth Science can help with



The Canterbury Earthquakes reflect intraplate deformation driven by plate boundary interactions

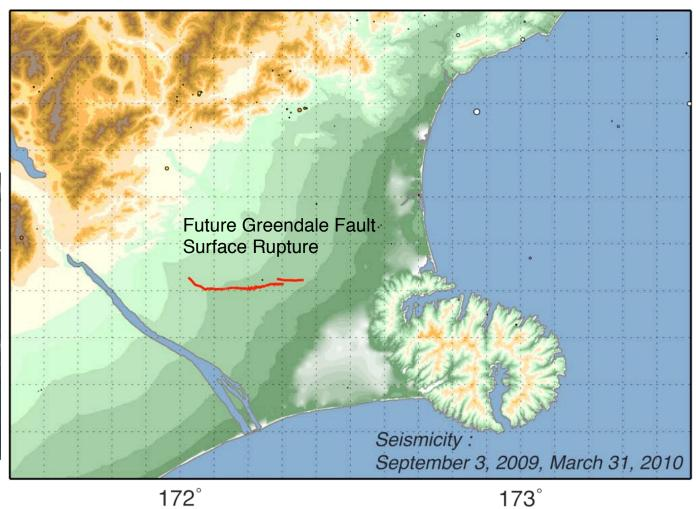




-43°

Background Seismicity -Virtually Nil

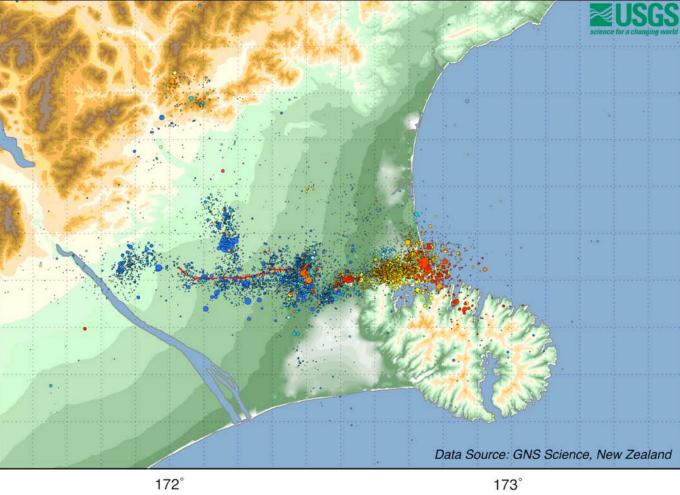


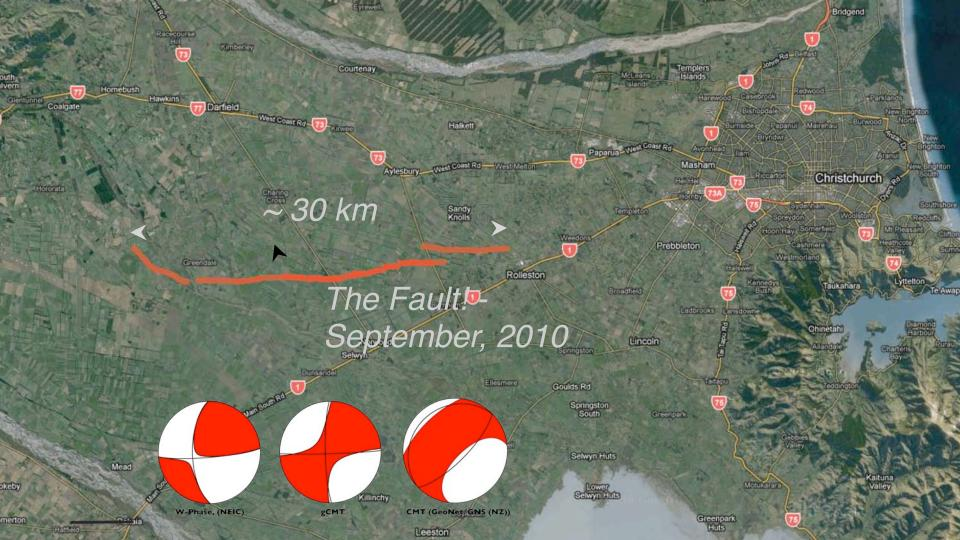


-43°

Big Changes in a year







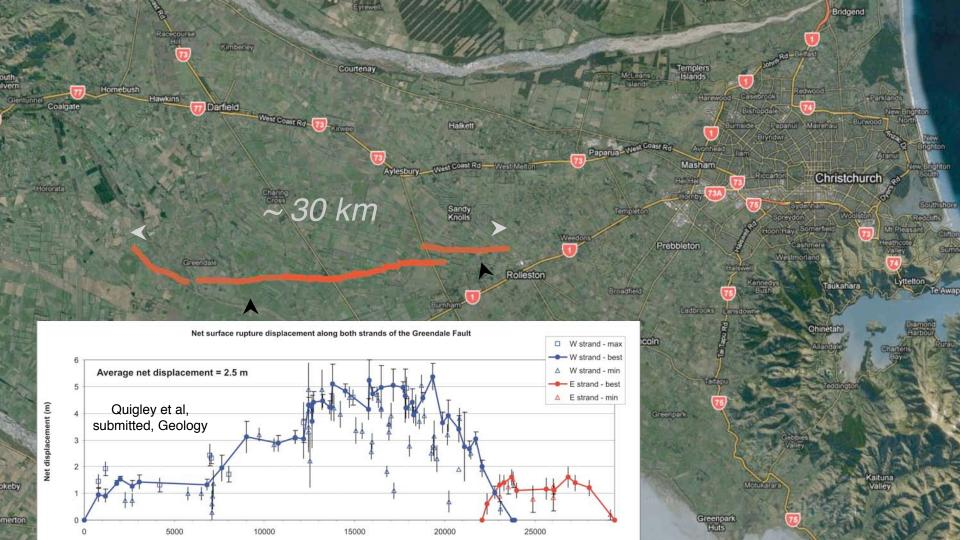






Ephemeral Fault Evidence







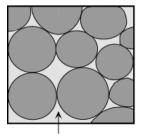


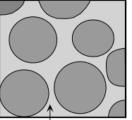
Liquefaction and Lateral Spreading



Water-Saturated Sediment

Liquefaction





Water fills in the pore space between grains. Friction between grains holds sediment together.

Water completely surrounds all grains and eliminates all grain to grain contact. Sediment flows like a fluid.







March 2010

September 2010





February 2011

September 2010

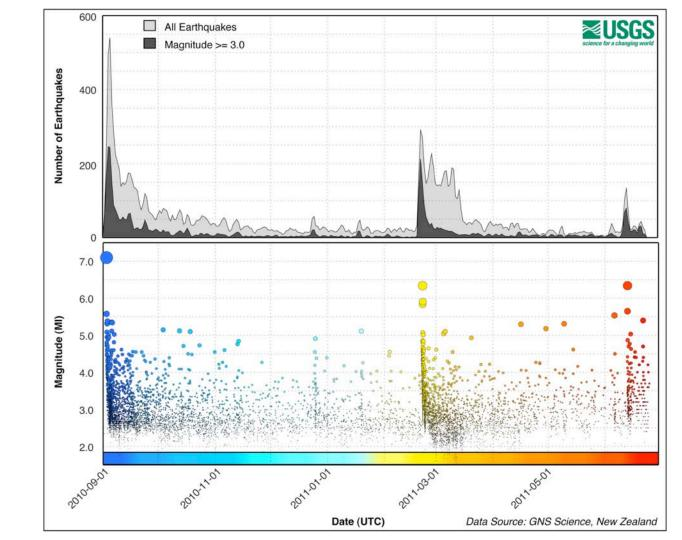


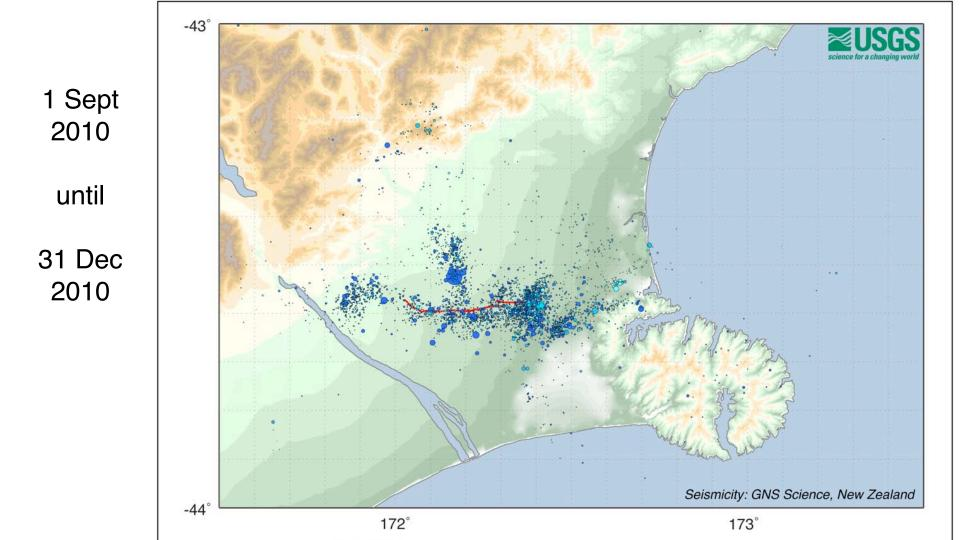
Liquefaction in the Rural Zone

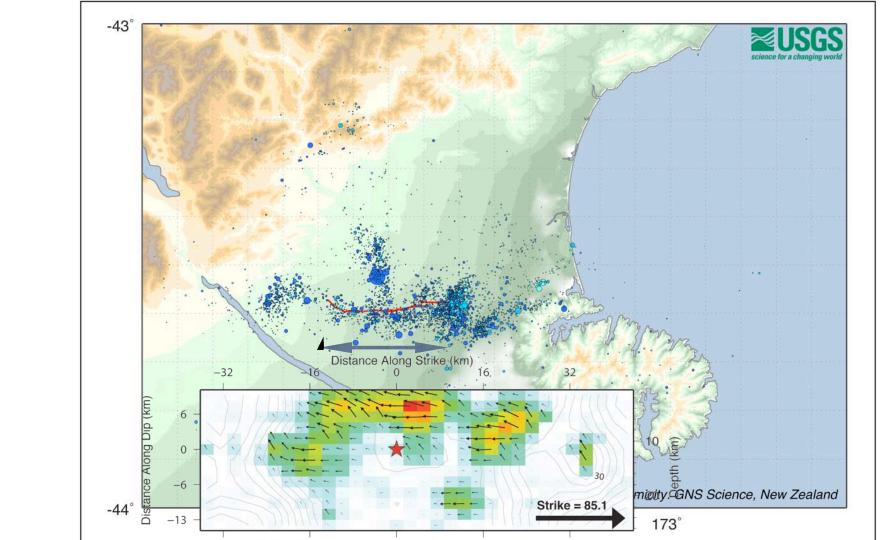


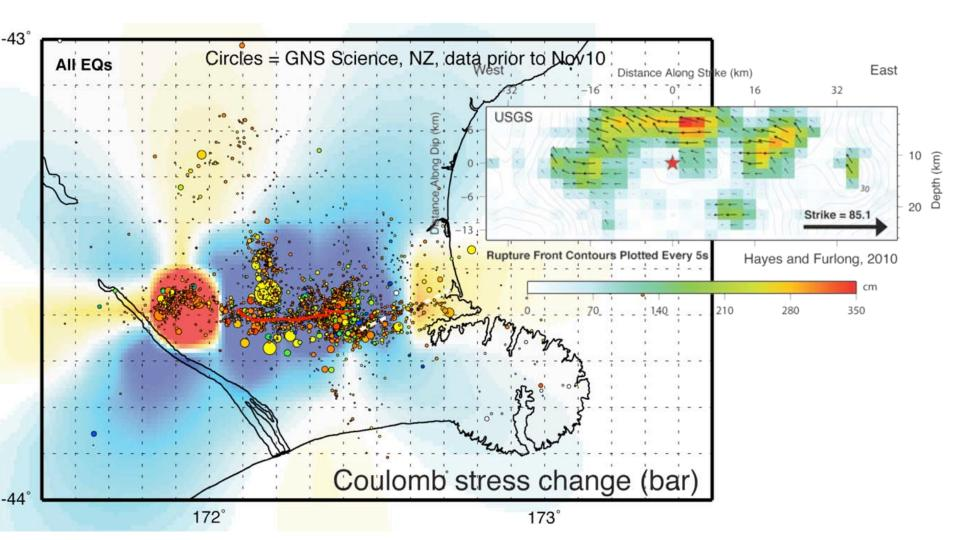


The Earthquake sequence - so far



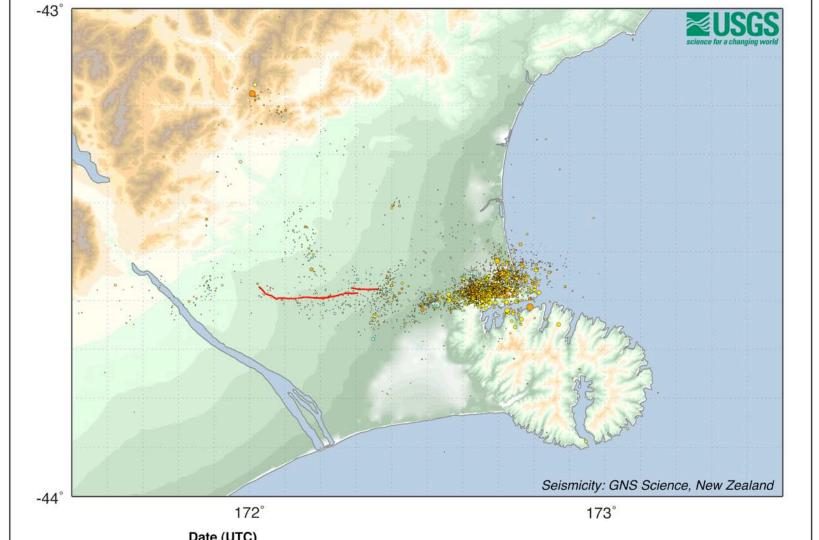




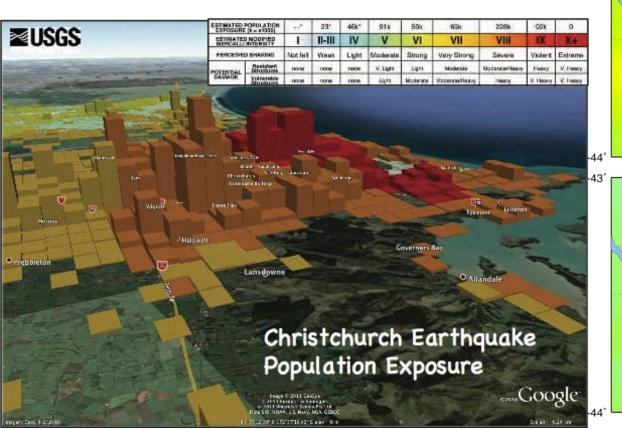


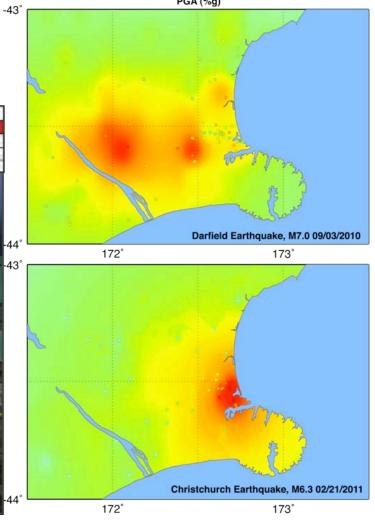



until 4 April 2011











4 April 2011 -43°

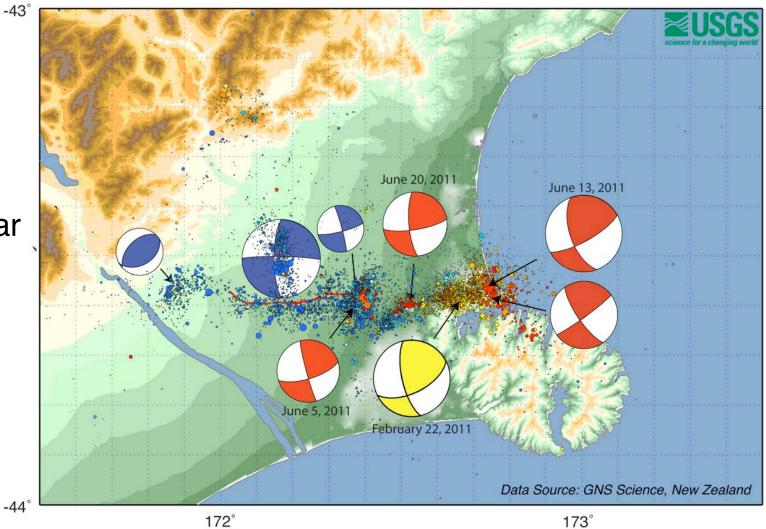
until

24 June

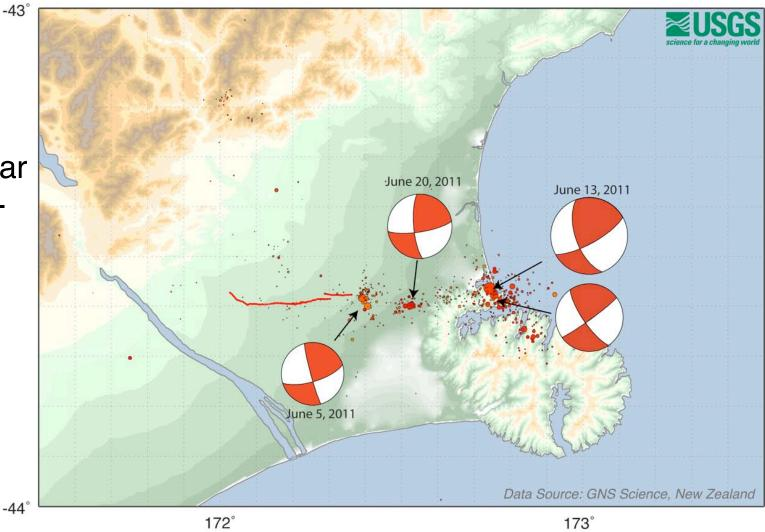
2011

Data Source: GNS Science, New Zealand . -44° 172° 173°

Very similar faulting or is it?



Very similar faulting or is it?

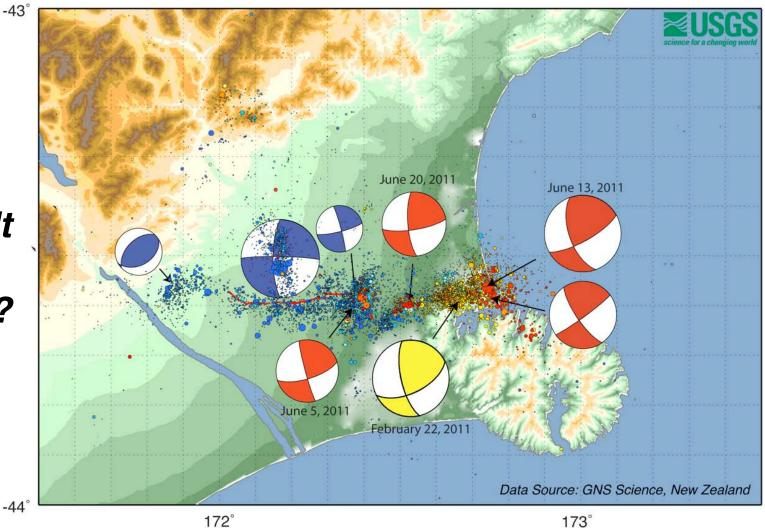


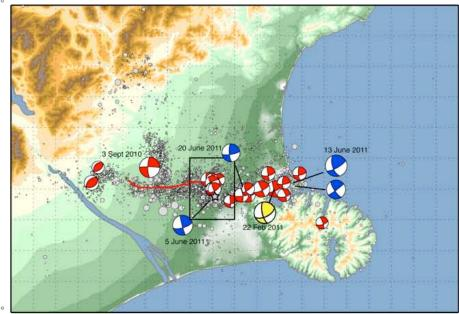
What does the future hold for Christchurch

Two Issues:

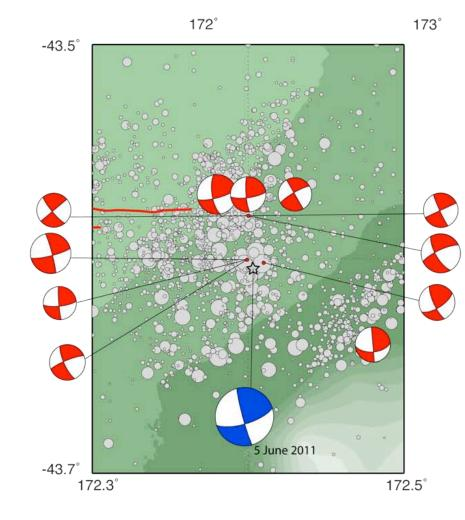
- Rebuilding the city
- More damaging earthquakes?

Is the fault system complete?



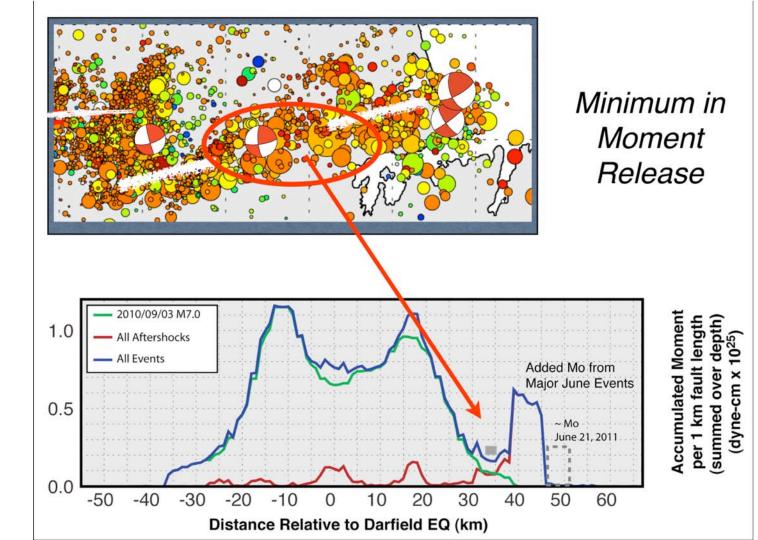


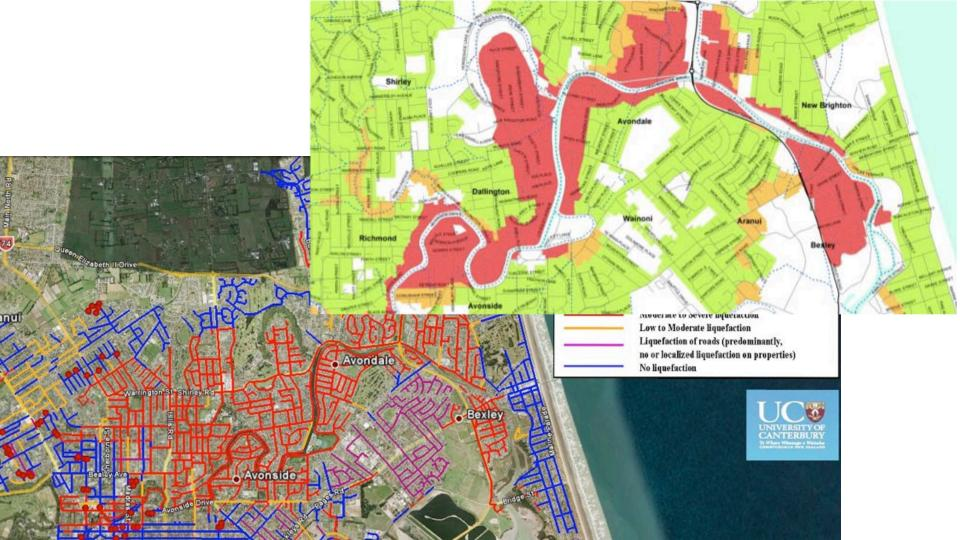
Significance of fault segment complexity?



43°

Is such a minimum in Mo significant ?





Is this unique to Christchurch, or an issue of global significance?

